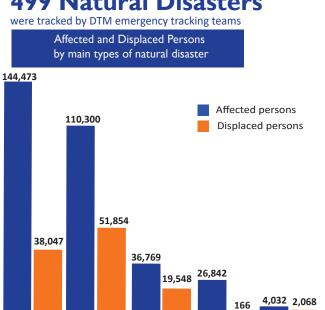
IOM BURUNDI EMERGENCY TRACKING OVERVIEW

NATURAL DISASTERS: JANUARY 2018 - DECEMBER 2021

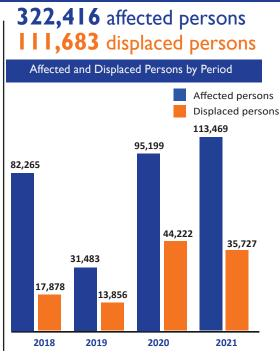


Publication: January 2022


499 Natural Disasters



Strong Winds Landslides

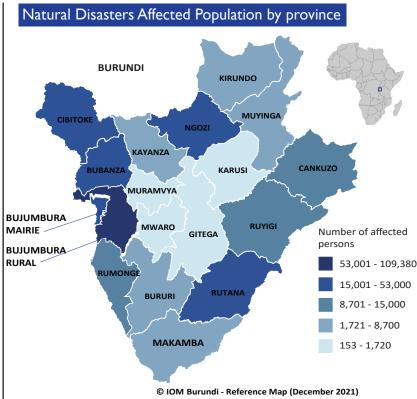


Rains Since 2018, natural disasters, in particular torrential rains, floods and strong winds that occurred in Burundi affected 322,416 persons, including 111,683 individuals who were displaced. During this period, the main affected provinces were Bujumbura Rural (109,380 affected persons), Ngozi (52,274 affected persons) and Bujumbura Mairie (39,464 affected persons). Alongside the severe human impact, these natural disasters destroyed many houses and infrastructures in the country.











METHODOLOGY

Torrential

Floods

The Emergency Event Tracking (EET) tool aims to collect information on large and sudden population movements. Information is collected by enumerators (Red Cross volunteers) through Key Informant Interviews (KII) and direct observation. Two enumerators per commune are in charge of emergency surveillance and report any emergency events that occured within 24 hours to the supervisor. After verification, the emergency events are shared with partners through the Whatsapp group (to inform partners on time for any emergency assistance). Every monday, a weekly dashboard is compiled and published regarding the emergency events which took place from Sunday to Saturday of the previous week (only severe events are published). These dashboards may be found at https://displacement.iom.int/burundi This overview provides information on natural disasters which occured from January 2018 to December 2021.













and Cooperation SDC