

FLASH REPORT: POPULATION DISPLACEMENT

North-east Nigeria - Adamawa State 10 JUNE 2022







Damaged Shelters: 70





OVERVIEW

Surging communal violence between ethnic and religious groups, and long-standing conflicts between farming communities and with nomadic herders are prevalent across north-east Nigeria. These conflicts are predominantly centered on disputes over land and cause great insecurity and widespread displacement across the region.

Between 06 to 09 June 2022, a series of clash between neighbouring Boshikiri community in Guyuk LGA and Kupte, Wuro Mallam Isa and Tudun Wada communities in Lamurde LGA in Adamawa state was reported which led to a wave of population displacement. Following this event, rapid assessments were conducted by DTM (Displacement Tracking Matrix) field staff with the purpose of informing the humanitarian community and government partners, and enable targeted response. Flash reports utilise direct observation and a broad network of key informants to gather representative data and collect information on the number, profile and immediate needs of affected populations.

The latest clash affected a total of 1,300 individuals in 200 households in Lamurde LGA of Adamawa State who were forced to flee their locations of origin into Kupte Primary School camp and Tudun Wada Primary School camp in Lamurde LGA of Adamawa State. A total of 30 casualties were recorded and 70 shelters were damaged.





The displaced population in Lamurde LGA ©IOM-DTM/2022



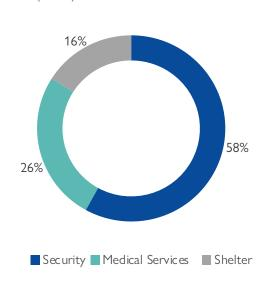


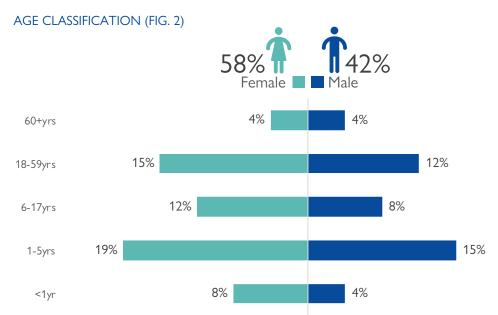




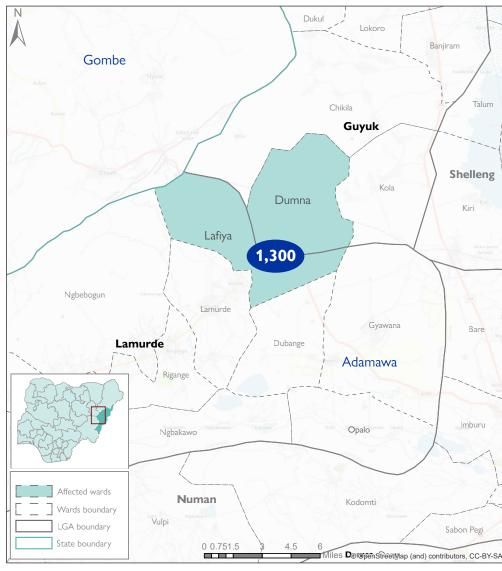


MOST NEEDED ASSISTANCE (FIG. 1)





AFFECTED WARDS



The map is for illustration purposes only. The depiction and use of boundaries, geographic names and related data shown are not warranted to be error free nor do the imply judgment on the legal status of any territory, or any endorsement or accordance of such boundaries by IOM.

"When quoting, paraphrasing, or in any other way using the information mentioned in this report, the source needs to be stated appropriately as follows: "Source: Displacement Tracking Matrix (DTM) of the International Organization for Migration (IOM), JUNE 2022."



