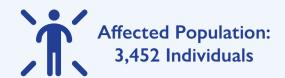


FLASH REPORT #103: POPULATION DISPLACEMENT North-west/North-central Nigeria

30 MAY - 05 JUNE 2022









Movement Trigger: Armed attacks

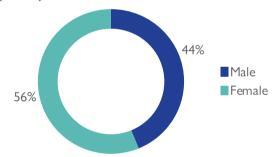
OVERVIEW

Nigeria's north-central and north-west zones are afflicted with a multidimensional crisis rooted in long-standing tensions between ethnic and religious groups and involves attacks by criminal groups and banditry/hirabah (such as kidnapping and grand larceny along major highways). During the past years, the crisis has accelerated because of the intensification of attacks and has resulted in widespread displacement across the region.

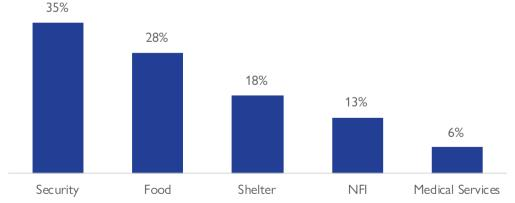
Between the 30th of May and 5th of June 2022, armed clashes and banditry have led to new waves of population displacement. Following these events, rapid assessments were conducted by DTM (Displacement Tracking Matrix) field staff to inform the humanitarian community and government partners, and enable targeted response. Flash reports utilise direct observation and a broad network of key informants to gather representative data and collect information on the number, profile and immediate needs of affected populations.

During the assessment period, the DTM identified an estimated 3,452 individuals who were affected by the attacks. In the LGA Sabuwa in the state of Katsina, 50 individuals were displaced in the ward Sayau. In the LGAs Gusau, Bukkuyum and Bungudu in the state of Zamfara, a total of 921 individuals were forced to flee to neighbouring wards. Additionally, in the LGA Kajuru of Kaduna State, 2,424 individuals were displaced in the wards Idon and Maro. A total of 112 casualties were reported, including 55 injuries and 57 fatalities.

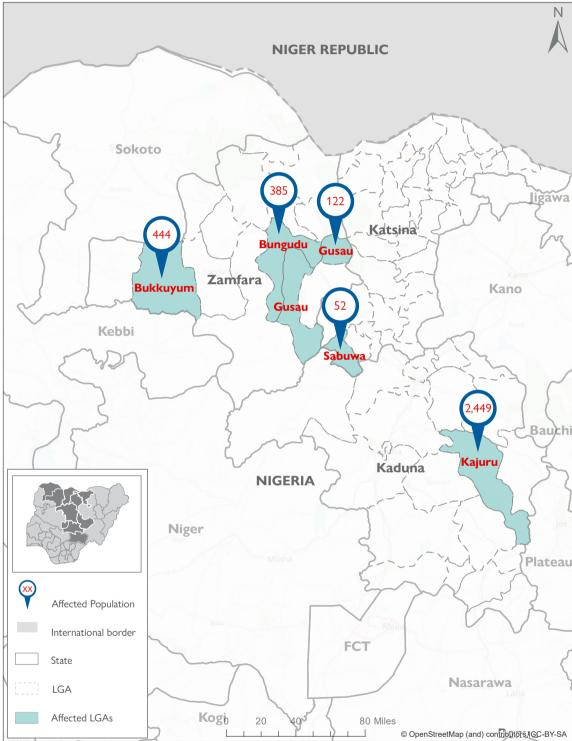
GENDER TOTAL (FIG. 1)



MOST NEEDED ASSISTANCE (FIG. 2)



AFFECTED LOCATIONS



The above map is for illustration purposes only. The depiction and use of boundaries, geographic names and related data shown are not warranted to be error-free nor do imply a judgmen on the legal status of any territory, or any endorsement or acceptance of such boundaries by IOM. The above figures Stated on the map refers to the total number of individuals affected, which includes the number of displaced persons and the fatalities recorded in the affected LGAs in the north-central and north-west region of Nigeria.

State	LGA	Cause of Incident	Number of Affected Households	Number of Affected Individuals	Casualties	Male	Female	Children	Number of Damaged Shelters
Kaduna	Kajuru	Attacks	490	2,449	38	1,132	1,317	811	0
Katsina	Sabuwa	Attacks	10	52	2	22	30	25	0
Zamfara	Gusau	Attacks	21	122	0	48	74	72	0
Zamfara	Bungudu	Attacks	42	385	42	143	242	200	0
Zamfara	Bukkuyum	Attacks	65	444	30	167	277	208	0
Grand Total			628	3,452	112	1,512	1,940	1,316	0

"When quoting, paraphrasing, or in any other way using the information mentioned in this report, the source needs to be stated appropriately as follows: "Source: Displacement Tracking Matrix (DTM) of the International Organization for Migration (IOM), Nigeria Mission, JUNE 2022.""



