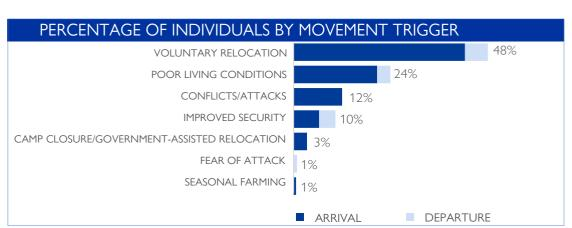
ETT Report: No. 258 | 10 - 16 January 2022

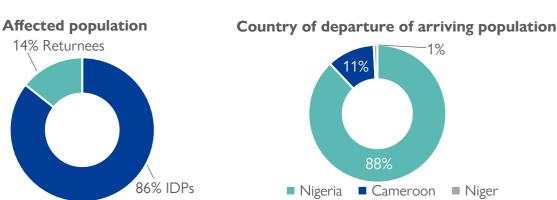
Arrivals: 2,829 individuals Departures: 458 individuals NEW ARRIVALS SCREENING BY NUTRITION PARTNERS 393 Children (6 - 59months) screened for malnutrition MUAC category of screened children Green: 319 Yellow: 51 Red: 23

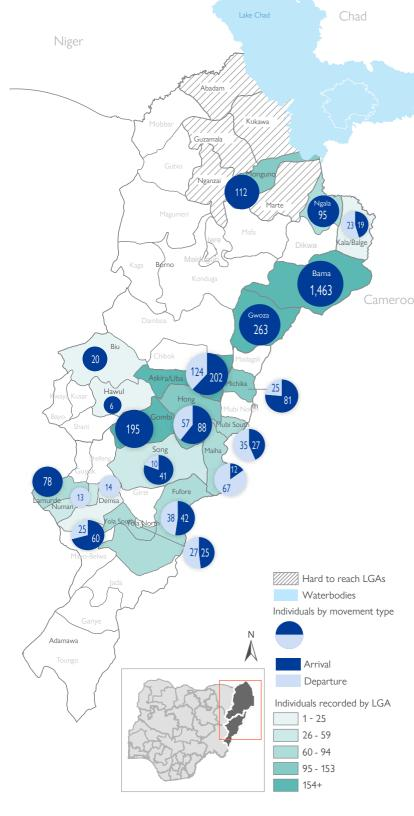
Between the 10th and 16th of January 2022, a total of 3,287 movements were recorded in Adamawa and Borno States. The recorded movements consisted of 2,829 arrivals and 458 departures. Arrivals were recorded at locations in Askira/Uba, Bama, Biu, Gwoza, Hawul, Kala/Balge, Monguno and Ngala Local Government Areas (LGAs) of the most conflict-affected Borno State and in Fufore, Gombi, Hong, Lamurde, Maiha, Michika, Mubi South, Song, Yola North and Yola South LGAs of Adamawa State.

Departures were recorded in Askira Uba, Kala/Balge LGA of Borno, and Demsa, Fufore, Hong, Maiha, Michika, Mubi South, Numan, Song, Yola North and Yola South LGAs of Adamawa State.

ETT assessments identified the following movement triggers: Voluntary relocation (1,594 individuals or 48%), poor living conditions (794 individuals or 24%), conflicts/attacks (398 individuals or 12%), improved security (343 individuals or 10%), camp closure/government-assisted relocation in Teachers Village and Bakassi Camps (110 individuals or 3%), fear of attack (28 individuals or 1%) and seasonal farming (20 individuals or 1%).







* Movements in Kala/Balge were captured by ETT outreach staff in the LGA

SUMMARY OF MAJOR MOVEMENTS

Bama: One thousand, four hundred and sixty-three (1,463) arrivals were recorded in Bama LGA of Borno State. The arrivals included 1,210 individuals from within Bama LGA and 253 individuals from the Marwa region in Cameroon. Seventy-eight per cent (78%) of the movements recorded were due to voluntary relocation and 22 per cent were due to poor living conditions.

Askira/Uba: Two hundred and two (202) arrivals and 124 departures were recorded in Askira/Uba LGA of Borno State. The arrivals included 122 individuals from Madagali LGA in Adamawa State, 49 individuals from within Askira/Uba LGA, 16 individuals from Girei LGA in Adamawa State, 10 individuals from Hawul LGA in Borno State and 5 individuals from Hong LGA in Adamawa State. The departures included 97 individuals to locations within Askira/Uba LGA and twenty-seven (27) individuals to Mubi South LGA in Adamawa State. Forty-six per cent (46%) of the movements recorded resulted from improved security conditions in areas of origin, 37 per cent were a result of conflicts/attacks, and 16 per cent were due to poor living conditions.

Gwoza: Two hundred and sixty-three (263) arrivals were recorded in Gwoza LGA of Borno State. The arrivals included 144 individuals from within Gwoza LGA, 61 individuals from the Marwa region in Cameroon, 32 individuals from Jere LGA and 26 individuals from Bama LGA in Borno State. Sixty-three per cent (63%) were due to conflicts/attacks and 37 per cent were a result of poor living conditions.

Gombi: One hundred and ninety-five (195) arrivals were recorded in Gombi LGA of Adamawa State. The arrivals included 90 individuals from Madagali LGA in Adamawa State, 75 individuals from Hawul LGA in Borno State and 30 individuals from Mubi South LGA in Adamawa State. Forty-six per cent (46%) of the movements were due to conflicts/attacks, 38 per cent were a result of improved security conditions in areas of origin and 15 per cent were due to voluntary relocation.

NEW ARRIVAL MALNUTRITION SCREENING SUMMARY (CHILDREN 6 - 59 MONTHS)

An exhaustive nutrition screening using Mid-Upper Arm Circumference (MUAC) and oedema for acute malnutrition was conducted by sector partners for 393 children of 6-59 months. Of the 393 children screened, the MUAC reading indicated that 23 children were recorded in the red category, 51 children in the yellow category and 319 children in the green category. No case of oedema was reported in the four LGAs assessed.

The results also included 134 children who arrived from neighbouring countries (121 in Bama LGA and thirteen in Gwoza LGA). Of all the 134 children measured, none was recorded in the red category, twelve were in the yellow category, and 122 were in the green category. All children found with acute malnutrition have been admitted for treatment. Please note, the data presented are not surveillance results and should be interpreted with caution.

MUAC Categories								
Green (>´	12.5cm)	Yellow (11.5cr	m - 12.5cm)	Red (<11.	Total			
Inaccessible	Accessible	Inaccessible	Accessible		Accessible			
77	170	5	40	3	17	312		
37	19	3	1	2		62		
5	0	1	0	1		7		
11	0	1	0			12		
130	189	10	41	6	17	393		
	Inaccessible 77 37 5 11	Inaccessible Accessible 77 170 37 19 5 0 11 0	Green (>12.5cm) Yellow (11.5cm) Inaccessible 77 Accessible 170 5 37 19 3 5 0 1 11 0 1	Green (>12.5cm) Yellow (11.5cm - 12.5cm) Inaccessible 77 Accessible 40 37 19 3 1 5 0 1 0 11 0 1 0	Green (>12.5cm) Yellow (11.5cm - 12.5cm) Red (<11.5cm - 12.5cm) Inaccessible 77 Accessible 170 Accessible 40 Inaccessible 40 3 37 19 3 1 2 5 0 1 0 1 11 0 1 0 0	Green (>12.5cm) Yellow (11.5cm - 12.5cm) Red (<11.5cm) Inaccessible 77 Accessible 170 Accessible 40 Inaccessible 30 Accessible 40 Accessible 31 Accessible 40 Accessible 31 Accessible 40 Accessible 31 Accessible 31 Accessible 40 Accessible 31 Accessible 31 Accessible 40 Accessible 31 Accessible 40 Accessible 31 Accessible 40 Ac		

Moderate Acute Severe Acute Nourished Malnutrition (SAM) Malnutrition (MAM)

Please note, the data presented above are not surveillance results and should be interpreted with caution.

Table 1. Details of movements by locations of assessment and locations of arrival/departure - only movements with at least 21 persons are listed below

		Movement location			ARRIVAL	DEPARTURE	GRAND
LGA	WARD	STATE	LGA	WARD	1		TOTAL
FUFORE	BETI	A D ANAANA /A	YOLA SOUTH	ADARAWO	26	-	26
	PARIYA	ADAMAVVA	SONG	SONG WAJE	-	21	21
	GARKIDA	BORNO	HAWUL	KWAJAFFA/HANG	75	-	75
	GOMBI SOUTH	ADAMAWA	MADAGALI	KIRCHINGAWURONGAYANDI	90	-	90
			MUBI SOUTH	GUDE	30	-	30
	HONG		HONG	HILDI	21	-	21
	KWARHI	A D A M A \ A / A		DAKSIRI	33	-	33
HONG	MAYO LOPE	ADAMAVVA		THILBANG	34	-	34
	SHANGUI			DAKSIRI	-	29	29
	UBA	BORNO	ASKIRA UBA	WAMDEO/GIWI	-	28	28
LAMLIBDE	LAFIYA	ADAMAWA	GUYUK	DUMNA	38	-	38
MAIHA MICHIKA MUBI SOUTH			NUMAN	IMBURU	40	-	40
	SORAU A	ADAMAWA	GIREI	GERENG	-	26	26
	MICHIKA I	A D A NA A VA (A	MUDI NIODTI I	BETSO	36	-	36
	TUMBARA/NGABILI	ADAMAVVA	MORINORIH		-	25	25
	GUDE	BORNO	ASKIRA UBA	CHUL RUMIRGO	27	-	27
SONG	song waje	ADAMAWA	FUFORE	PARIYA	21	-	21
YOLA SOUTH	ADARAWO	ADAMAWA	FUFORE	BETI	-	25	25
	CHUL/RUMIRGO	AD AMALA/A	MUBI SOUTH	GUDE		27	27
VCNIDV/I IDV	LASSA	ADAMAYYA	MADAGALI	KIRCHINGAWURONGAYANDI	122	-	122
ASKIRAVUDA	WAMDEO/GIWI	BORNO	ASKIRA UBA	CHUL RUMIRGO		97	97
BAMA	ZADAWA/HAUSARI			UBA	49	-	49
	BUDUWA/BULA CHIRABE	BORNO	BAMA	KUMSHE/NDUGUNO	265	-	265
		CAMEROON	MARWA	MORA	253	-	253
	SHEHURI/HAUSARI/MAIRI	BORNO	BAMA	MBULIYA/GONIRI/SIRAJA	168	-	168
				sabsabwa/soye/bulongu	777	-	777
	GWOZA WAKANE/BULABULIN	BORNO	GWOZA	DURE/WALA/WARABE	41	-	41
				HAMBAGDA/LIMANKARA/NEW SETTLEMENT	73	-	73
GWOZA	PULKA BOKKO		BAMA	SHEHURI/HAUSARI/MAIRI	26	-	26
			JERE	GOMARI	32	-	32
		CAMEROON	MARWA	MORA	61	-	61
KALABALGE	RANN "A"	CAMEROON	MARWA	MAKARI	-	23	23
MONGUNO	MONGUNO	BORNO	MAIDUGURI	MAISANDARI			75
NGALA	NGALA WARD		NGALA				60
		BORNO					35
	FUFORE GOMBI HONG LAMURDE MAIHA MICHIKA MUBI SOUTH SONG YOLA SOUTH ASKIRA/UBA BAMA GWOZA KALABALGE MONGUNO	FUFORE BETI PARIYA GARKIDA GOMBI SOUTH HONG KWARHI HONG KWARHI HONG MAYO LOPE SHANGUI UBA LAMURDE LAFIYA MICHIKA I TUMBARA/NGABILI MUBI SOUTH GUDE SONG SONG WAJE YOLA SOUTH ADARAWO CHUL/RUMIRGO LASSA WAMDEO/GIWI ZADAWA/HAUSARI BAMA GWOZA FULKA BOKKO KALABALGE RANN "A" MONGUNO NIGALA WARD	FUFORE FUFORE BETI PARIYA GARKIDA GOMBI SOUTH HONG KWARHI HONG KWARHI HONG MAYO LOPE SHANGUI UBA BORNO LAMURDE LAFIYA MICHIKA I TUMBARANGABILI MUBI SOUTH ADAMAWA ADAMAWA MICHIKA I TUMBARANGABILI MUBI SOUTH ADAMAWA SONG SONG WAJE ADAMAWA ADAMAWA ADAMAWA ADAMAWA ADAMAWA ADAMAWA ADAMAWA ADAMAWA SHEHURI/HAUSARI/MAIRI BORNO CAMEROON KALABALGE RANN "A" MONGUNO NGALA NGALA WARD BORNO BOR	LGA WARD STATE LGA	LIGA	FURDER BETI	PURORE BETI

The depiction and use of boundaries, geographic names, and related data shown on maps and included in this report are not warranted to be error-free, nor do they imply a judgment on the legal status of any territory or any endorsement or acceptance of such boundaries by IOM

When quoting, paraphrasing, or in any way using the information mentioned in this report, the source needs to be stated appropriately as follows: "Source: Displacement Tracking Matrix (DTM) of the International Organization for Migration, Nigeria Mission, January 2022'

For more information or to report an alert, please contact: DTM Nigeria: iomnigeriadtm@iom.int



https://displacement.iom.int/nigeria; https://dtm.iom.int/nigeria





