

Gwoza, Hawul, Kala/Balge, Konduga, Monguno and Ngala Local Government Areas (LGAs) of the most conflict-affected Borno State, and in Demsa, Fufore, Girei, Gombi, Hong, Lamurde, Madagali, Maiha, Michika, Mubi North, Mubi South, Numan, Song, Yola North and Yola South LGAs of Adamawa State.

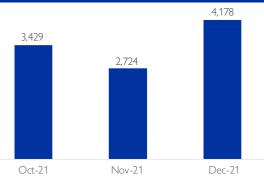
Departures were recorded in Askira/Uba, Bama, Gwoza, Kala/Balge and Konduga LGAs of Borno, and Demsa, Fufore, Girei, Gombi, Hong, Lamurde, Madagali, Maiha, Michika, Mubi North, Mubi South, Numan, Song, Yola North and Yola South LGAs of Adamawa State.

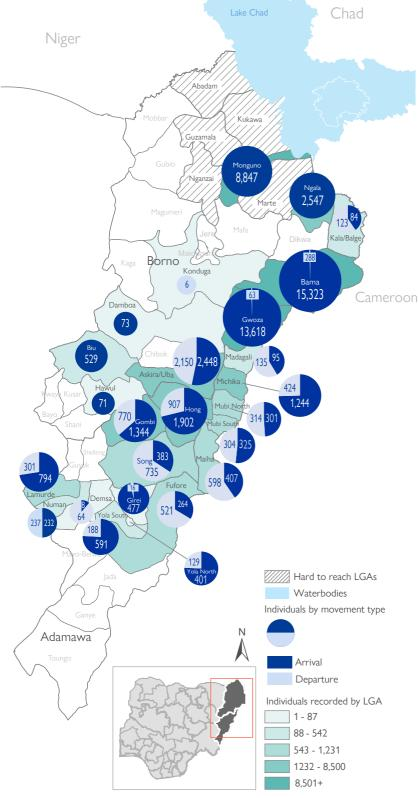
Out of the 60,581 movements recorded, 4,854 were recorded from neighbouring countries which composed of 2,579 IDPs and 2,275 Returnees. Of these arrivals, 4,743 individuals were from Cameroon and 111 individuals from the Republic of Niger. Seventy-two per cent (72%) of the new arrivals reported to have relocated voluntarily, 15 per cent relocated due to poor living conditions, 12 per cent relocated due to conflicts/attacks, and the remaining 1 per cent relocated due to improved security.

ETT assessments identified the following movement triggers: Voluntary relocation (35%), poor living conditions (19%), camp closure/government-assisted relocation (18%), improved security (16%), conflicts/attacks (7%), fear of attack (2%), involuntary relocation (2%), seasonal farming (less than 2 per cent) and military operations (less than 1 per cent).

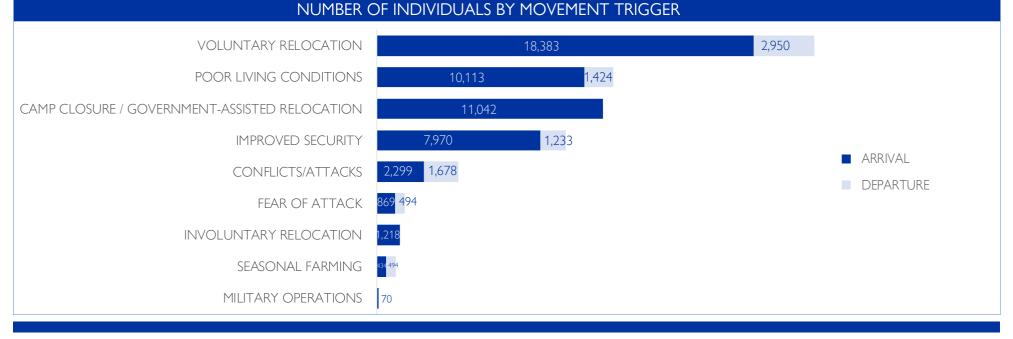


NUMBER OF ARRIVALS FROM HARD TO REACH AREAS






\* Movements in Kala/Balge were captured by ETT outreach staff in the LGA



IOM's Emergency Tracking Tool (ETT) is deployed in Nigeria's northeastern states. Only Local Government Areas (LGAs) in which the IDP population changed since the latest DTM round of assessments are represented in this report. The data has been collected by DTM staff deployed at the locations listed and cross-checked with the partners on the ground.



MAIDUGURI

M.C

9,184

1,328

JERE

7,821

2,086

MARWA

1,638

1,583

ASKIRA UBA

1,130

727

GWOZA

517

1,049

HONG

403

609

SONG

309

260

MADAGALI

220

118

MAIHA

156

269

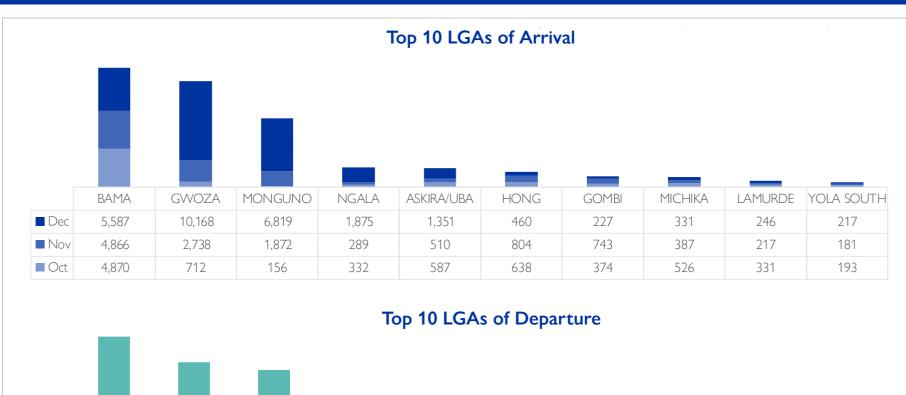
BAMA

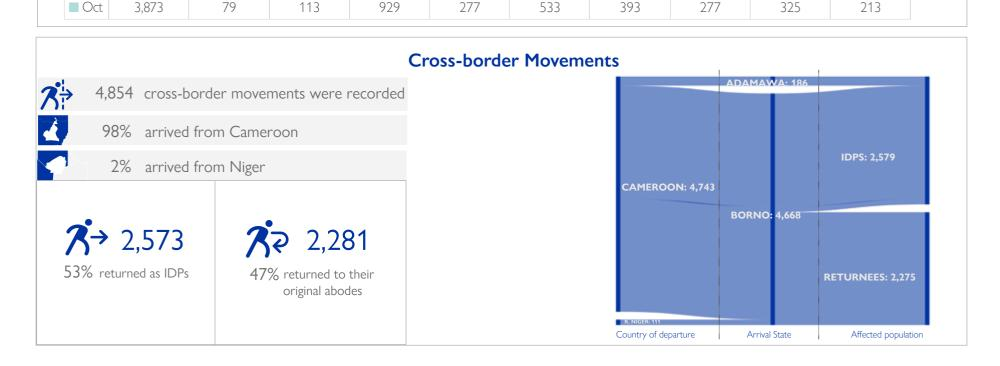
5,288

3,286

Dec

Nov





Emergency Tracking Tool Reports Released on Movements Tracked between October to December 2021		
Report 243 (27 September - 03 October 2021)	Report 248 (01 - 07 November 2021)	Report 253 (06 - 12 December 2021)
Report 244 (04 - 10 October 2021)	Report 249 (08 - 14 November 2021)	Report 254 (13 - 19 December 2021)
Report 245 (11 - 17 October 2021)	Report 250 (15 - 21 November 2021)	Report 255 (20 - 26 December 2021)
Report 246 (18 - 24 October 2021)	Report 251 (22 - 28 November 2021)	Report 256 (27 December 2021 - 02 January 2022)
Report 247 (25 - 31 October 2021)	Report 252 (29 November - 05 December 2021)	

The depiction and use of boundaries, geographic names, and related data shown on maps and included in this report are not warranted to be error-free, nor do they imply a judgment on the legal status of any territory or any endorsement or acceptance of such boundaries by **IOM**.

When quoting, paraphrasing or in anyway using the information mentioned in this report, the source needs to be stated appropriately as follows: "Source: Displacement Tracking Matrix (DTM) International Organization for Migration, Nigeria Mission [January, 2022],".

For more information or to report an alert, please contact: DTM Nigeria: iomnigeriadtm@iom.int







https://displacement.iom.int/nigeria; https://dtm.iom.int/nigeria