

## **COVID-19 Point of Entry Dashboard:**North East Nigeria.

27 JUNE - 3 JULY 2020



### **KEY FIGURES**



330 ス→

Total movements (within, incoming and outgoing) observed

### **OVERVIEW**

IOM DTM in collaboration with the World Health Organization (WHO) and the state Ministry of Health have been conducting monitoring of individuals moving into Nigeria's conflict-affected northeastern states of Adamawa and Borno under pillar four (Points of entry) of COVID 19 preparedness and response planning guidelines.

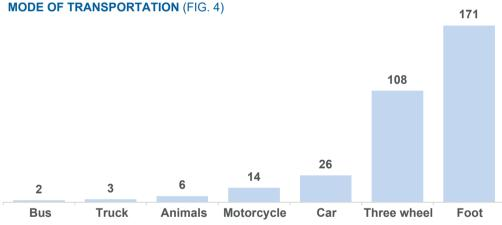
During the period 27 June - 3 July 2020, 330 movements were observed at Six Points of Entries in Adamawa and Borno states. Of the total movements recorded, 122 were incoming from Extreme-Nord, 2 from Centre in Cameroon and 20 incoming from N'djamena in Chad Republic.

A range of data was collected during the assessment to better inform on migrants' nationalities, gender, reasons for moving, mode of transportation and timeline of movement as shown in Figures 1 to 4 below:

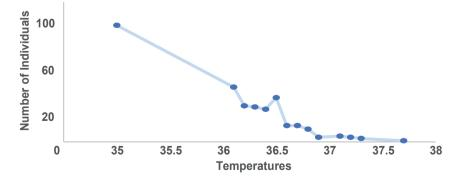
# MAIN NATIONALITIES OBSERVED (FIG. 1) Chadian Cameroonain Nigerian GENDER (FIG. 2) 37% 63%

#### **REASONS FOR MOVEMENT (FIG. 3)**

Reason for Movement	Number of Individuals	In Percentage
Movement Due to Fear of COVID	6	2%
Family Visit	16	5%
Seasonal	46	14%
<b>Economic Migration</b>	109	33%
Short Term Local Movement	153	46%
Grand Total	330	100%

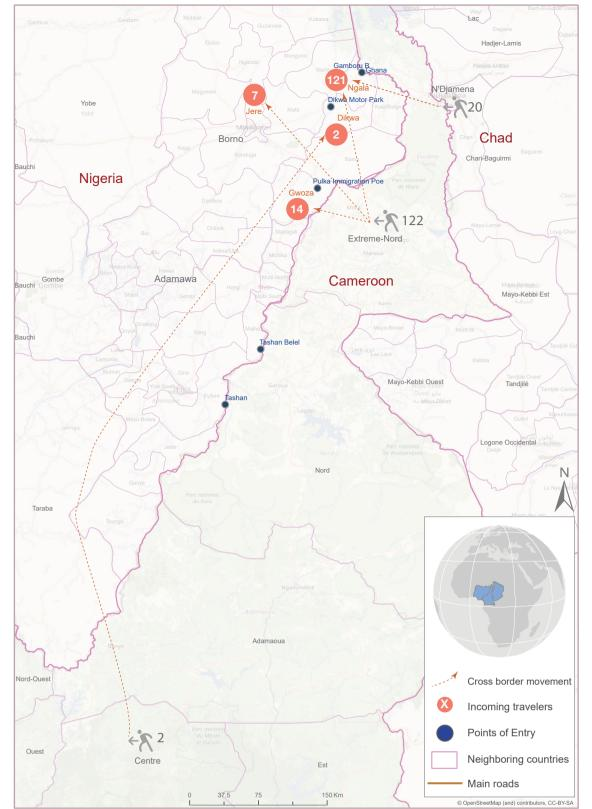


### **TEMPERATURES TAKEN** (FIG. 5)



HAVE YOU SOUGHT ANY MEDICAL CARE IN ANY HEALTH FACILITY WITHIN THE LAST 14 DAYS? (FIG. 6)





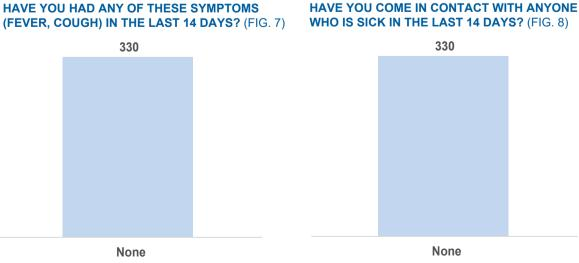
SOURCE: ESRI, IOM & OPENSTREETMAP (OSM)

The map is for illustration purposes only. The depiction and use of boundaries, geographic names and related data shown are not warranted to be error free nor do they imply judgment on the legal status of any territory, or any endorsement or acceptance of such boundaries by IOM

### PASSENGERS HEALTH SCREENING

Through interviews with travelers by enumerators at Points of Entry, information was obtained from travelers' points of departures, intended destination, vulnerabilities, temperatures, reasons for moving and mode of transport. Additional questions concerning the COVID-19 pandemic were asked to determine if travelers exhibit any symptoms of coronavirus; if they had come in contact with anyone who exhibiting such symptoms or might have died from it?

Furthermore, the assesment was to check if travelers had taken any medications in the last 24 hours and also to know if they are aware of the authorities to call in case of emergencies. The results are shown in figures 5 to 8.



"When quoting, paraphrasing, or in any other way using the information mentioned in this report, the source needs to be stated appropriately as follows: "Source: Displacement Tracking Matrix (DTM) of the International Organization for Migration (IOM), July 2020"





