

## FLASH REPORT, OVERVIEW- TROPICAL STORM ANA



IOM/INGD 72 Hours Aftermath Rapid assessment

Damages recorded in the communities assessed - Nampula, Zambezia, Sofala and Tete Provinces

IOM MOZAMBIQUE | NAMPULA, ZAMBEZIA, SOFALA AND TETE PROVINCES

31 JANUARY 2022

















Localities

On 24 January 2022, Tropical Storm Ana made landfall in Angoche district, Nampula. The storm has significantly affected the provinces of Nampula, Zambezia and Tete. Further reports of damages have been recorded in Sofala, Niassa and Cabo Delgado provinces. Situational overviews recorded by the National Institute for Disaster Management and Risk Reduction (INGD) report at least 126,198 individuals affected, 210 people injured, 21 people killed as well infrastructure damages to 144 electricity lines, 249 schools and 39 health centers (OCHA, 30 January 2022).

Through an existing network of enumerators on ground, IOM, in close coordination with INGD, has been providing logistical and technical support in rapid assessments within the first 72 hours of Tropical Storm Ana landfall. Within these assessments, a total of 18 Accommodation centers were mapped across the provinces of Zambezia (15), Nampula (1) and Tete (3). As of 31 January, 16 Accommodation Centre have been deactivated- leaving 2 centers providing shelter for storm-affected families in Tete. An estimated 89% of all displaced families (13,323 households) have temporarily moved-in with a neighbour.

Detailed, joint multi-sectoral needs assessments, led by INGD and in collaboration with humanitarian partners, are currently ongoing. IOM's Displacement Tracking Matrix (DTM) teams continue to support in rapid assessments in Tete, Niassa, Sofala, Nampula and Zambezia - flagging locations, primary needs and impacts across communities yet to be evaluated through in-depth multi-sectoral assessments.

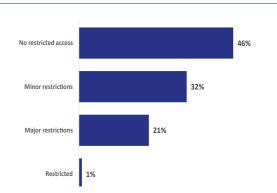
#### RAPID ASSESSMENT

Following these events, rapid assessments were conducted by the International Organization for Migration (IOM) in collaboration with the National Institute for Disaster Management and Risk Reduction (INGD), from the 25 January 2022. Rapid assessments are still ongoing with a focus on understanding the extent of initial displacements across accommodation centers and hosting communities as well as damages to houses and facilities across all affected localities in Tete, Niassa, Sofala, Nampula and Zambezia Provinces.

As a result of the impact of Tropical Storm Ana, an estimate of 42,800 families had their houses completely/partially destroyed in the districts assessed so far. Of these 80% are in Nampula (34,244 houses), 15% in Zambezia (6,488 houses), 2% in Tete (812 houses) and 3% in Sofala (1,256). In addition, 21 tents and 16 emergency shelters were completely or partially destroyed due to the rain and strong winds.

IOM/INGD identified 409 latrines and 8 water points damaged. Moreover, localities assessed so far identify at least 98 schools reporting partial and major damaged. Affected schools are in Nampula (62), Zambezia (29), Sofala (7) provinces. A total of 259 classrooms were completely or partially damaged in the affected schools.

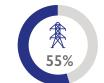
In assessed locations, 16 health centres were also completely/partially damaged in Nampula (14) and Zambezia (2)



Accessibility status of assessed localities in the



26% of localities reported that houses were flooded



There is no electricity in 55% of localities assessed Estimation of IDP households whose homes, emergency shelters and tents are completly destroyed

25% Items for sleeping **Emergency Shelter** 20% Cooking items Mosquito nets Blankets Hygiene product Lighting Mats Solar Lamp Buckets 1%

> Top types of NFI needed but not accessible to affected populations



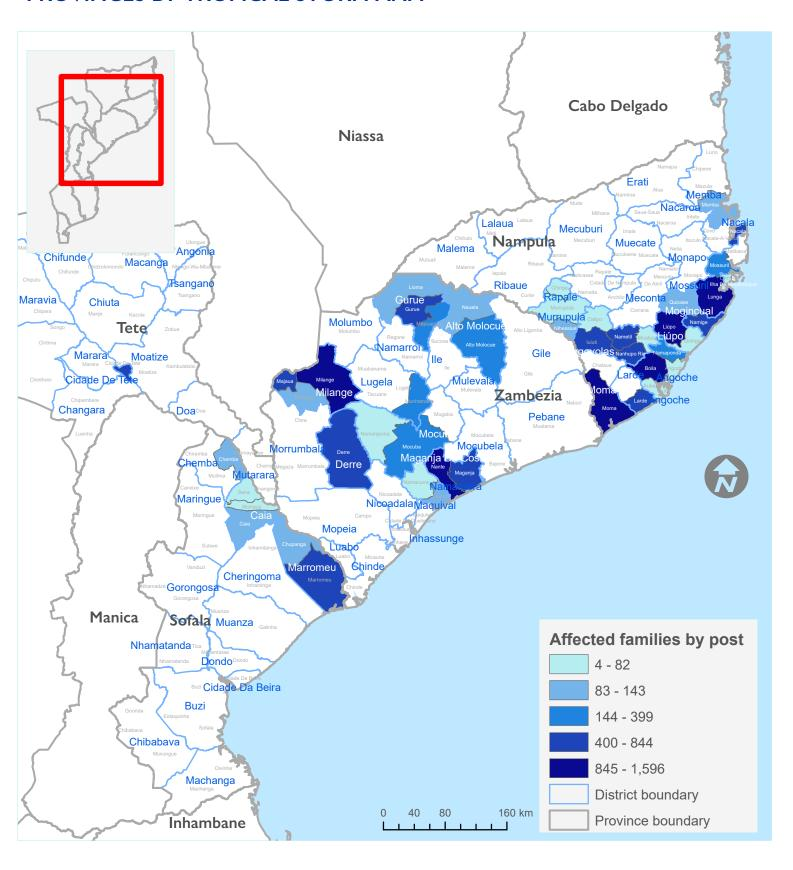
# LOCALITIES AFFECTED IN NAMPULA, ZAMBEZIA, SOFALA, AND TETE PROVINCES BY TROPICAL STORM ANA

The table below summarizes the extent of damages to shelters and facilities across all localities assessed in Nampula, Zambezia, Sofala, and Tete Provinces. Please note that the total figure provided is a sum of affected structures (both partially and totally destroyed). For  $more\ information,\ and\ to\ have\ access\ to\ the\ complete\ data\ set,\ please\ contact\ the\ IOM/DTM\ team\ (DTMMozambique@iom.int).$ 

Province	District	Post	No. of permanent houses completely destroyed?	No. of permanent houses partially destroyed?	No. of emergency shelters on the site are completely/ partially destroyed?	No. of tents on the site are completely/ partially destroyed?	No. of health center completely/ partially destroyed?	schools completely/ partially destroyed?	No. of damaged latrines (in unit)	No. of water points were damaged or not working?
Nampula	Angoche	Angoche	19	-	-	-	-	-	-	-
		Aube	58	24	-	-	1	3	-	-
		Boila	505	528	-	-	-	5	-	-
		Namaponda	111	123	-	-	-	1	-	-
	Nampula	Nampula	6,358	18,024	15	4	3	16	2	2
	Ilha De Moçambiqu		11	62	-	-	-	1	-	-
	Larde	Larde	207	263	-	-	1	8	-	-
	Liúpo	Liúpo	215	1,381	-	-	2	8	-	-
		Quinga	44	13	-	-	-	7	-	-
	Memba	Memba	41	78	1	17	1	-	4	-
	Mogincual	Namige	106	403	-	-	-	-	-	-
	1410gilleual	Quixaxe	16	113	-	-	1	-	-	-
	Mogovolas	Calipo	10	71	-	-	-	-	-	-
		Iuluti	429	252	-	-	-	1	-	-
		Muatua	29	-	-	-	1	1	-	-
		Nametil	553	8	-	-	-	2	-	-
		Nanhupo Rio	137	465	-	-	-	2	-	-
	Moma	Moma	508	849	-	-	4	-	-	-
	Mossuril	Lunga	345	858	-	-	-	4	-	-
		Mossuril	-	212	-	-	-	-	-	-
	Murrupula	Chinga	70	-	-	-	-	3	-	-
		Murrupula	80	-	-	-	-	-	-	-
		Nihessiue	126	-	-	-	-	-	-	-
	Nacala	Nacala	298	241	-	-	-	-	5	3
Sofala	Caia	Caia	32	66	-	-	-	-	-	-
		Murraça	35	18	-	-	-	-	41	-
		Sena	19	50	-	-	-	-	-	-
	Chemba	Chemba	43	91	-	-	-	6	3	-
	Marromeu	Chupanga	8	87	-	-	-	-	-	3
		Marromeu	159	648	-	-	-	1	127	-
Tete	Cidade De Tete	Cidade De Tete	807	5	-	-	-	-	-	-
Zambezia	Alto Molocue	Alto Molocue	44	248	-	-	-	3	-	-
		Nauela	15	86	-	-	1	-	-	-
	Derre	Derre	51	536	-	-	-	2	-	-
	Gurue	Gurue	775		-	-	1	-	-	-
		Lioma	51	54	-	-	-	-	-	-
		Mepuagiua	59	200	-	-	-	-	-	-
	Lugela	Munhamade	76	130		-	-	-	-	-
		Maganja	342	142	-	-	-	-	-	-
	Maganja Da Costa	Nante	489	570	-	-	-	-	-	-
		Majaua	119	425	-	-	-	12	169	-
	Milange	Milange	936	344	-	-	-	12	58	-
		Mongue	-	143	-	-	-	-	-	-
	Mocuba	Mocuba	-	399	-	-	-	-	-	-
		Mugeba	-	-	-	-	-	-	-	-
		Namanjavira	-	4	-	-	-	-	-	-
		Macuze	1	121	-	-	-	-	-	-
	Namacurra	Namacurra	38	21		-	-	-	-	-
	Grand Total		14,375		16	21	16	98	409	8

## POSTS AFFECTED IN NAMPULA, ZAMBEZIA SOFALA, AND TETE

### PROVINCES BY TROPICAL STORM ANA



Website: https://displacement.iom.int/mozambique Feedback: DTMMozambique@iom.int @IOM\_Mozambique

When quoting, paraphrasing, or in any other way using the information mentioned in this report, the source needs to be stated appropriately as follows: The International Organization for Migration January, 2022, Displacement Tracking Matrix.

