Wau Masna Collective Centre Flow Monitoring

April – June 2021

IOM's Displacement Tracking Matrix (DTM) continued conducting Displacement Site Flow Monitoring (DSFM) at Wau Masna Collective Centre. In the second quarter of 2021 (April – June), 1,454 interviews were conducted, representing 3,571 individual movements. This quarter recorded a 73 per cent decrease in surveyed day movements, as people travel in and out of the camp to pursue livelihood activities including farming / fishing (15%), to make purchases (10%), make / sell charcoal (9%), and to access healthcare services (9%). Longer temporary movements were primarily for farming or fishing activities (32%), visiting friends or family (20%), and avoiding the congested site due to concerns of COVID-19 (9%), with 51 per cent lasting more than six months. Masna recorded an increased number of new arrivals (284) between April and June compared to 53 in the previous quarter, 86 per cent of whom came because of insecurity / conflict related issues. DTM encounted only three persons intending to permanently leave the collective centre during the second quarter of 2021.

Displacement Site Flow Monitoring (DSFM) involves interviewing a cross-section of persons passing through the site's entry and exit points. DTM aims to provide partners with a better understanding of mobility dynamics into and out of the sites categorized as same-day movement, temporary (overnight) travel, new entries and (intended) permanent exits. Interviews are conducted seven days a week from 8 a.m. to 5 p.m. DSFM provides indicative traveller profiles rather than comprehensive or representative estimates.

June Population Count

2,732 ind. (740 households)



1,338 (49%) Male

New Arrivals n = 284



1,394 (51%) Female



Farming / fishing Most common reason:

Temporary Travel n = 339 43% Female

Farming / fishing

Most common reason:



Most common reason:

Not safe / insecurity because of conflict

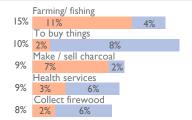




Most common reason:

Life is now better in destination

Top reasons for same day movement



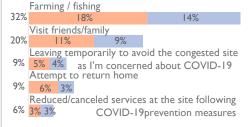
Reasons continued:

Visit friend / family (8%), religious service (6%), access to cash (5%), collect elephant grass (5%), food distribution on-site (5%), other livelihood activity (5%), education (4%), sand / soil (4%), and other (7%),

Daily gate count

Gate count is not being conducted at Wau Masna collective centre

Top reasons for temporary movement



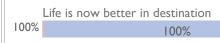
Reasons continued:

Education (5%), religious services (4%), employment (3%), Reasons continued. make / sell charcoal (3%), check / repair property (3%), health Other (1%). services (3%), and other (3%)

Top reasons for new arrival



Top reason for permanent exit

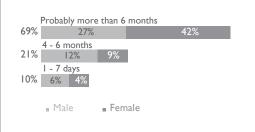


No other reasons were recorded.

Intended period of stay / time spent away



Intended period of stay at the site



Type & top destinations of pemanent exit

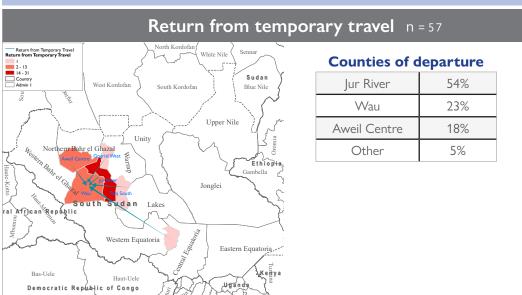
Type a top destinations of permanent exit					
Type of Destination	% of permanent exit	Main location by nature destination			
Former area but new home	100%	Tonj North			
New home, different area	-	-			
Former area but new home	-	-			
Other displacement site	-	-			

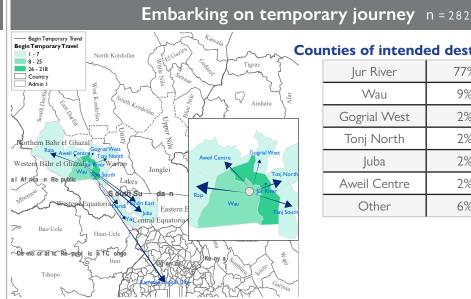




Wau Masna Collective Centre Flow Monitoring

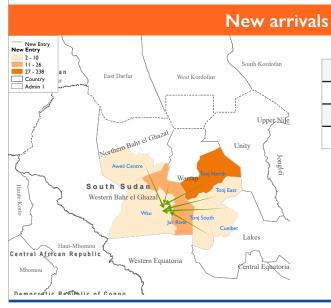
Movement Dynamics





unties of intended destinations					
	Jur River	77%			
	Wau	9%			
	Gogrial West	2%			
	Tonj North	2%			
	Juba	2%			
	Aweil Centre	2%			
	Other	6%			

The maps above do not include same-day travel, which tends to be limited to the immediate surroundings of the site.



Counties of departure		
Tonj North	84%	
Jur River	9%	

n = 284

Jur River	9%
Tonj East	4%
Other	3%

Permanent exit n = 3**Counties of intended destinations** 100% Sudan East Darfur Tonj North Northern Bahr el Ghazal Warrap South Sudan Western Bahr el Ghazal Lakes Western Equatoria







